

#### Waterford Waterway Management District Minutes Tuesday December 14th, 2021 at 6PM

### This meeting was held in person at the Waterford Town Hall and online using Zoom

- 1. Call to Order at 6pm. Greg, Bill, Grant, Dan, Alex, Margaret present. Scott not present.
- 2. Review and act on Claims-December 2021
  - *a.* Margaret Motioned: <u>to approve claims as listed plus the additional up to \$325 Bill</u> <u>requested in the motion below. Bill seconded. Approved 6-0.</u>
  - *b.* Bill motioned: <u>that the WWMD approve an increase to the boat launch DNR fee</u> not to exceed an additional \$325. Grant seconded. Approved 6-0.
- 3. Review of Small-Scale Dredging Project Update-Grant presented.
  - a. Grant updated the commission on where the ESR committee stands currently on the dredging project.
    - i. Margaret: Concern about a specific area proposed to be dredged and if it needs to be dredged. Grant states that riparians in all areas have indicated by their signatures the desire for dredging. We will also have contact with riparians in the future to finalize our plans.
    - ii. Bill:
      - 1. Why is Foxwood in blue on the maps. Grant: That indicates no channel in front of riparians.
      - 2. Will the channels and riparian dredging be done on year one. Grant: Yes.
      - 3. Clarified the max allowed depth to dredge is 5 ft per the DNR.
      - 4. Concern about the ability for riparians to exit the program. Doing so could skew our numbers and put the program in jeopardy. Grant: Concern about residents on a fixed income. Does not seem like it will be an issue based on initial indications.
    - iii. Alex. Is in favor of the current plan and moving forward.
    - iv. Dan. Is in favor of the current plan and moving forward.
    - v. Greg.
- a. Greg confirmed that we fulfilled the public bidding process responsibility on the RFP requirements and since there were no interested parties that submitted a bid, we have the ability to reach out specifically to engineering firms in order to negotiate the best deal possible to achieve our objectives
- b. We need to get current info out there.
- c. Need some additional people other than commissioners to help the dredging process.
- d. Will need to talk about meetings, communications, regulatory requirements and plan on exactly what will need to be followed up in the next phase of the process

- e. A roadmap to a riparian meeting has been drafted by Grag and Grant
- f. A legal review for a document for people to sign onto the project.
- g. A timeline for moving forward.
- vi. Grant: No other comments.
- 4. Opportunity for Public to address commission
  - a. Gary. Is there enough support in IVB? What are the proposed channels. Grant: Yes, there is solid support. Channels will be addressed after the meeting with Gary. Gary: If there isn't support from riparians, what happens? Grant: We will determine that later. Gary? Target cost? Grant: \$400 per owner per year for up to 10 years.
  - b. Justin: 4919 Elm Island Circle. Will there be opportunity for individuals to add to the permit for their area. Potentially. It would be another permit.
  - c. Mike Barrett: Clarification of channel depths. Recommendations about assisting low-income riparians to keep the project going.
- 5. Adjourn Meeting. Bill motion to adjourn meeting. Margaret seconded. Meeting adjourned approved 6-0 at 7:01pm.



#### Waterford Waterway Management District Agenda Tuesday December 14th, 2021 at 6PM

### This meeting will be held in person at the Waterford Town Hall and online using Zoom

- 1. Call to Order
- 2. Review and act on Claims-December 2021
- 3. Review of Small-Scale Dredging Project Update
- 4. Opportunity for Public to address commission
- 5. Adjourn Meeting

Waterford WWMD is inviting you to a scheduled Zoom meeting.

Join Zoom Meeting

https://us06web.zoom.us/j/81652252773?pwd=Mi9Jc0M3Rm5ldnJOUzhLdVZqTUZoQT09

Meeting ID: 816 5225 2773 Passcode: 169023 One tap mobile +13017158592,,81652252773#,,,,\*169023# US (Washington DC) +13126266799,,81652252773#,,,,\*169023# US (Chicago)

Dial by your location +1 301 715 8592 US (Washington DC) +1 312 626 6799 US (Chicago) +1 929 205 6099 US (New York) +1 253 215 8782 US (Tacoma) +1 346 248 7799 US (Houston) +1 669 900 6833 US (San Jose) Meeting ID: 816 5225 2773 Passcode: 169023 Find your local number: https://us06web.zoom.us/u/kcfyxCi8QN 6:11 PM

12/14/21 Accrual Basis

#### Waterford Waterway Management District **Claims Report**

#### All Transactions

Туре	Date	Num	Name	Memo	Split	Open Balance	
Bill Bill Bill Bill Bill	11/19/2021 11/21/2021 11/24/2021 12/15/2021 01/08/2022	407840 ESTIMATE ESTIMATE	Southern Lakes Newspapers,LLC Margaret Shoptaw Gregory Horeth Bill McCormick Your Store All	Bid Notice Dredging Engineering RFP Quickbooks Subscription Quickbooks Subscription Additional Fees for DNR Launch Improvem Annual Storage Fee	Small Scale Dredging Office Supplies Office Supplies Launch Improvements Storage	-18.63 -349.99 -367.49 -325.00 -400.00	
Total						-1,461.11	



-Dredging will start after July 4<sup>th</sup>, 2022 if approved by riparian voters in early 2022. Dredging prior to July 1 is not allowed by the DNR due to the presence of four endangered species. Dredging will continue through December.

-The project manual for dredgers to bid on is planned to be completed prior to April 1.

-We are currently in the permitting process with the DNR.

-Bidding for dredging by dredging contractors will take place in April. Bidders will be allowed to bid on mechanical and/or hydraulic methods.

-Project areas can be seen on attachments B, C and D.

-A physical description of the areas where the project areas are can be seen in attachment G.

-Quantities of sediment to be removed from each are is detailed in attachment A.

-Sediment will be spread on farmer's fields in close proximity to the waterway.

-Channels included in the project area are to be 25 feet wide, and 1.5' of sediment will be removed from these channels to a depth of 1.5' less than currently exists. This totals 86,000 cubic yards and will be removed in 2022. The length of the channels varies.

-In addition to the channels, which are typically between 50 and 100 feet from the shoreline, directly affected and participating owners will have a 30' lane dredged from their shoreline or pier out to the 25' wide channel, removing 50 cubic yards from that lane in 2022. We will get pricing for removing 50 cubic yards from the same lane each year through 2024. The DNR permit we apply for will include dredging through 2024. A greater amount than this may constitute a "large scale dredging project." The total amount will be 149,285 cubic yards.

-Not every owner in the project areas will have the lane from their shoreline or pier out to the 25' channel dredged. Some have opted not to. Should a minimum percentage of owners in a project area not be met, that area will not be eligible for the channel in front of it to be dredged. The minimum percentage varies based on the total amount of owners in the area and specific details are not available at this time.

-Only directly affected owners will be assessed an annual special charge above and beyond the current WWMD special charge. This amount is yet to be determined, however the goal is \$400 per year or less for up to ten years. A lower rate will apply for owners of Marina Cove and Foxwood Crossing condominiums as the total frontage of each is less than 20 feet. The special charge must be voted on by directly affected owners and a majority vote will determine the fate of the project.



# Waterford Waterway Management District

**Small Scale Dredging Project** 

### Vision:

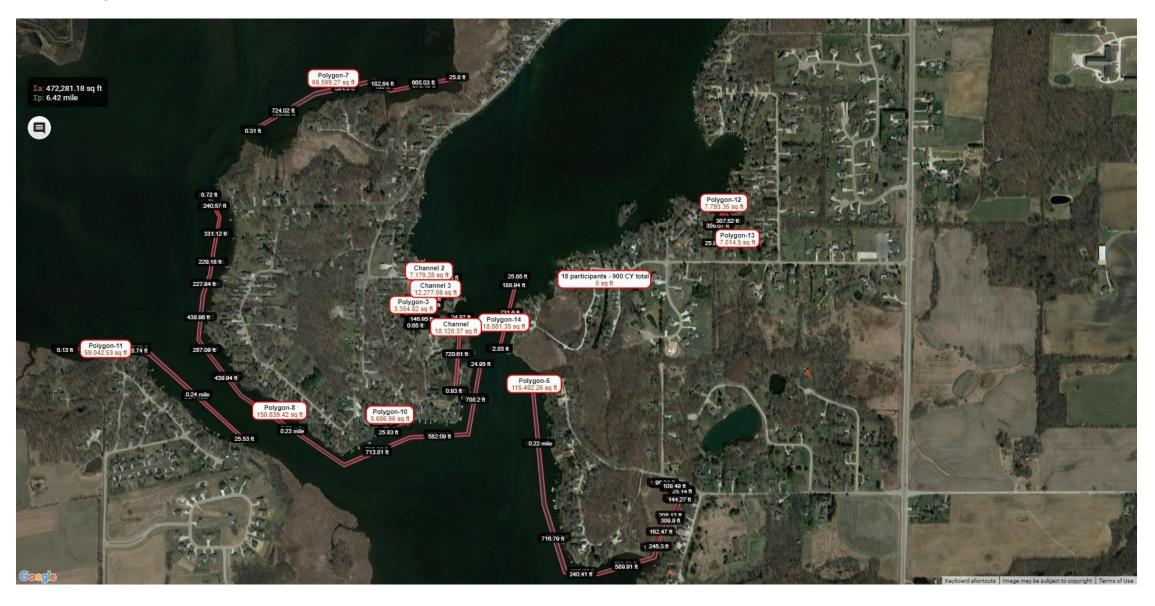
To provide rapid and continuous impact to riparian owners who struggle to navigate from their piers to the lake and river and increase navigability for all users in the channels adjacent to those properties.

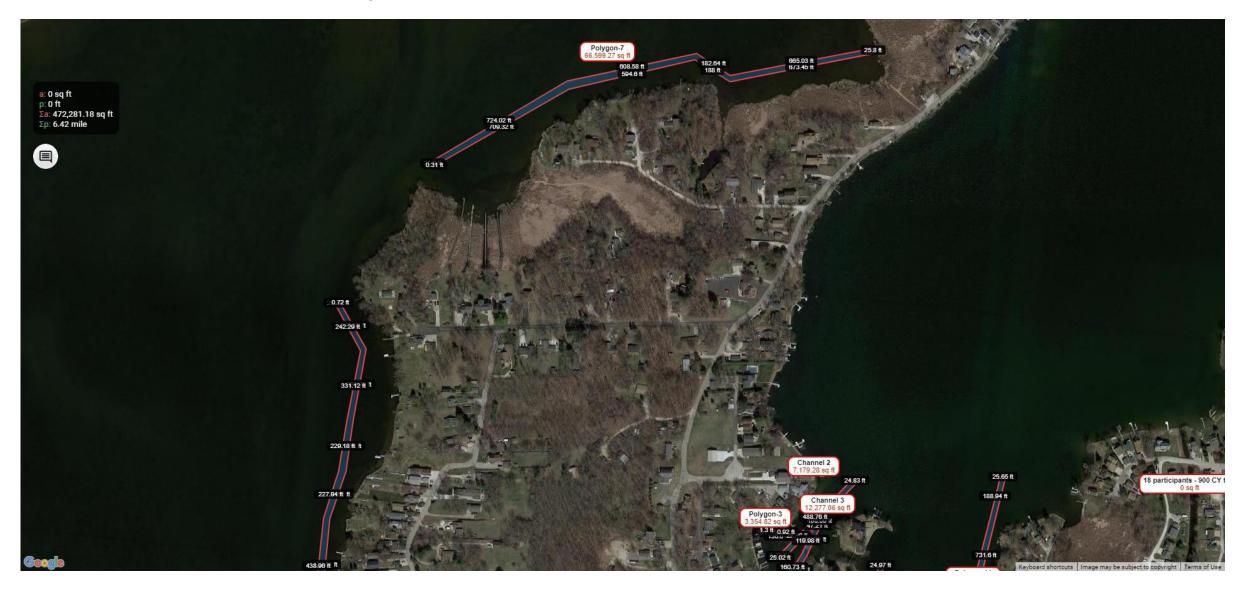
### Areas in Need:

Shallow bays along the river, in the lake, and just north of the dam where navigation from piers or shoreline has gotten increasingly difficult or is now non-navigable.

		Navigation Path Sq Footage -	Navigation Path CY	Estimated # of Participants		
	Polygon #	Dredged 1.5 feet depth 25 ft			Participant CY @ 50CY	
		wide			each for 3 Yrs	Total Cubic Yards
South						
Elm Island Bay	11-13	118,247	6,569	51	7650	14,219
Fox Isle Condos and Marina Cove Condos	13-17	69,823	3,879	70	10500	14,379
Foxwood		-	-	56	8400	8,400
		188,070	10,448	177	26,550	36,998
Central						
Buena Lake	5,7,8,	210,856	11,714	70	10500	22,214
Island View Bay	0,2,10,13	113,772		50		-
War Bonnet and Island View Ct	6	26,213	1,456	9	1350	-
Elm Island Circle and Riverside Rd channel	11	49,791	2,766	15	2250	5,016
Elm Island Drive and Circle	10	60,146	3,341	20	3000	6,341
		460,778	25,599	164	24,600	50,199
North						
Conservancy Bay to Mouth of Tichigan Lake						
Channel Road	8	150,839		45		-
Γlchigan Road and White Oak Lane	10	5,686		29	4350	4,666
Forest Isle Lane and Orchard Lane	7	66,599		21		-
Riverside Road and Buena Park Rd	11	59,042	3,280	26	3900	7,180
Tichigan Bays	1-3	40,930	2,274	26	3900	6,174
Burma Road Bays	12,13	14,807	823	19	2850	3,673
River Bay Rd	5	115,492	6,416	47	7050	13,466
Linda's Canal	4	-	-	18	2700	2,700
Heidelberg Circle	14	18,881	1,049	8	1200	2,249
		472,276	26,238	239	35850	62,088
TOTALS		1,121,124	62,285	580	87,000	149,285

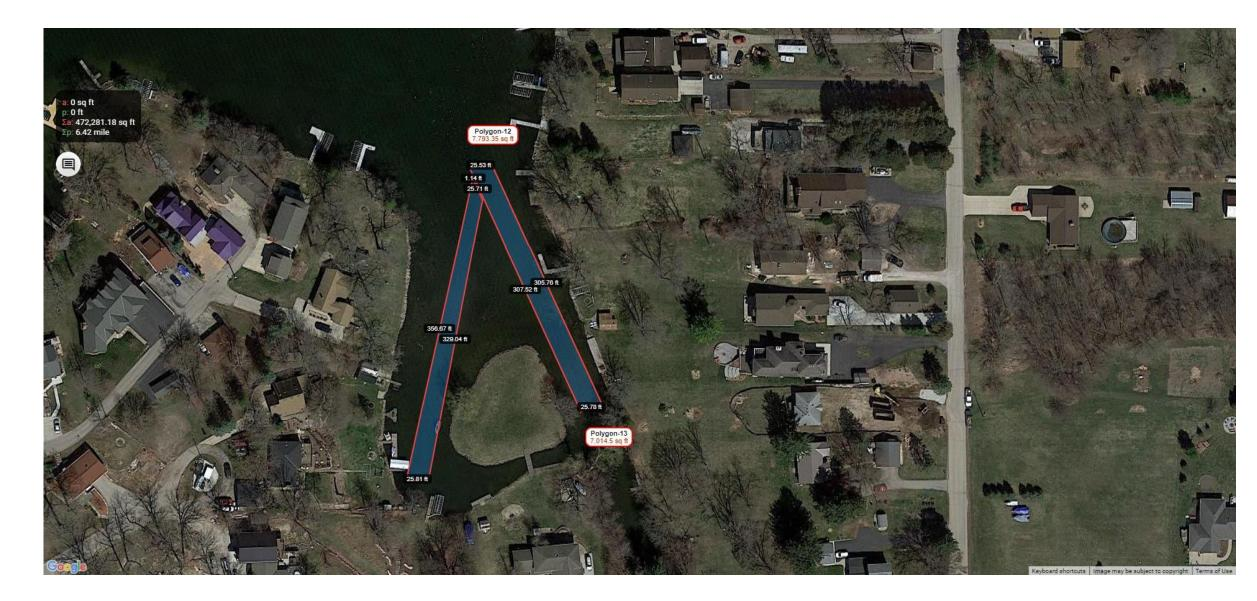
## Project Areas (north):





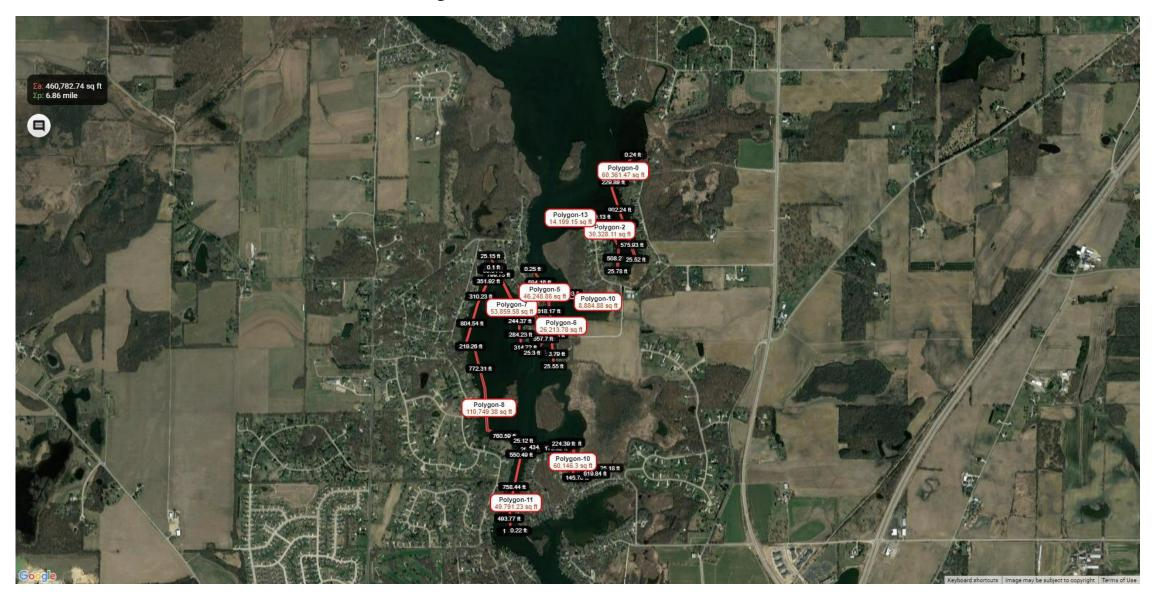




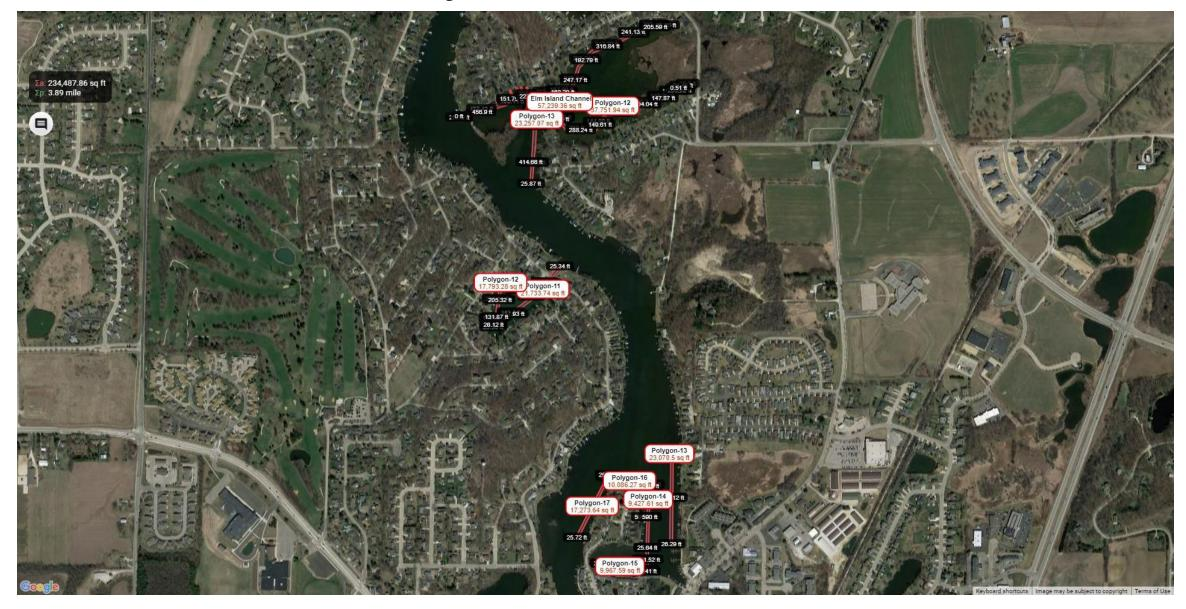




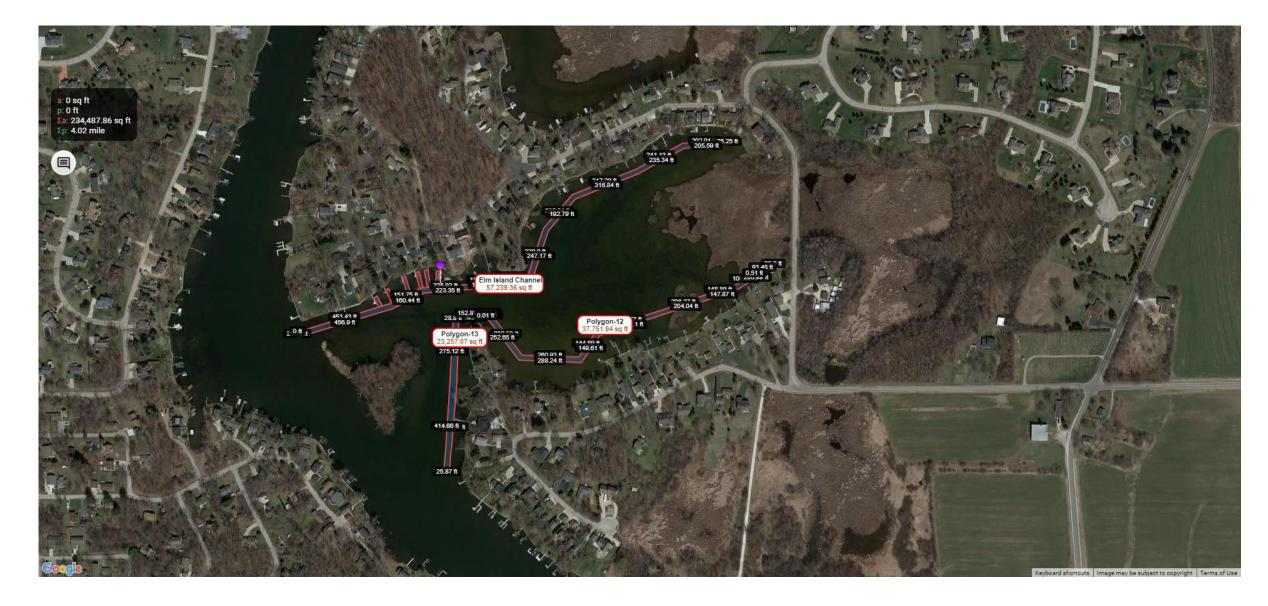
# North/Central Project Areas:

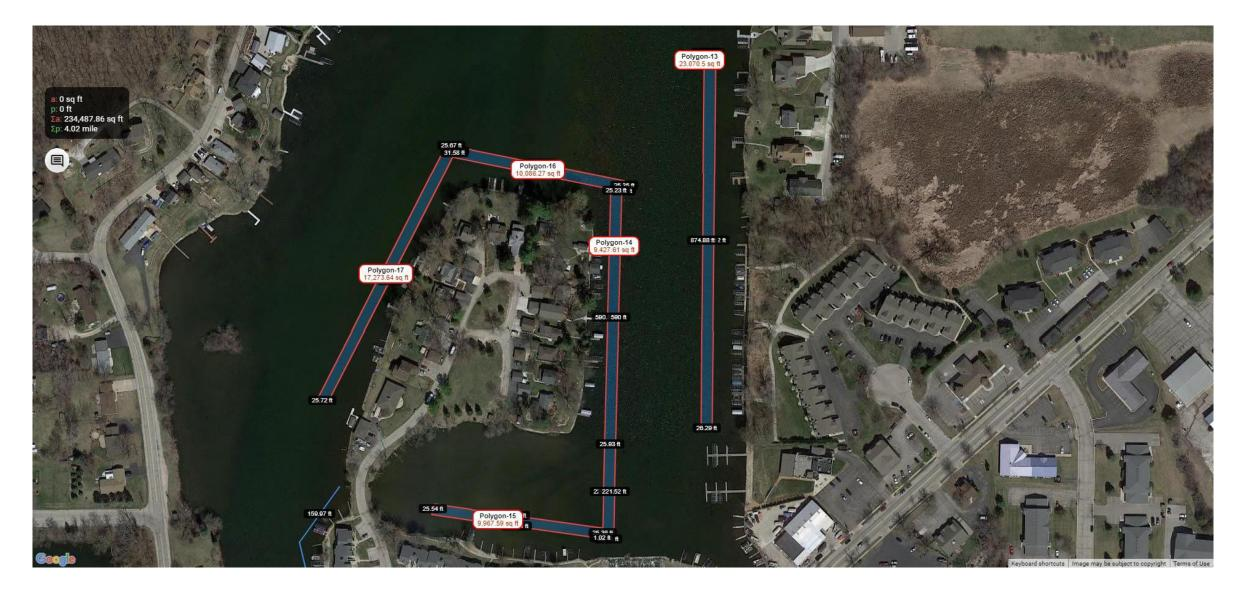


# Central/South Project Area:



### Elm Island Bay Project Area (zoomed in):







Elm Island Bay & Fowlers Bay

From 4622 Empire Lane *East* to 4732 N River Bay Road From 28811 Elm Island Drive *West* to 29333 Elm Island Dr From 28910 Elm Island Drive *West* to 29030 Elm Island Dr From 5020 Elm Island Circle *Northwest* to 4946 Elm Island Circle \**Excludes 4920 Elm Island Circle North to 4944 Elm Island Circle*\* From 4918 Elm Island Circle *South* to 4800 Elm Island Circle

### Buena Lake

From 4735 Riverside Road *North* to 4901 Riverside Road From 4909 Riverside Road *North* to 5239 Riverside Road From 5409 Scenery Drive *North* to 5737 Scenery Drive From 5724 Peninsula Drive W *South* to 5401 Peninsula Drive W From 5729 Peninsula Drive E *South* to 5405 E Peninsula Drive E

Island View Bay (50 Properties, 2,500 CY per year) From 28702 Gawin Dr West to 28712 Gawin Dr From 5718 Island View Dr Southeast to 5633 Island View Ct From 28810 Wood Dr East to 28713 Wood Dr From 5700 N River Bay Rd North to 5962 N River Bay Rd

#### Conservancy Bay to Mouth of Tichigan Lake

From 29214 Forest Isle Lane *West* to 29314 Forest Isle Lane (Includes Dickinson Ln) From 29318 Orchard Land *West* to 29429 Riverview Lane From 6732 Channel Road *South* to 6400 Channel Road From 6401 Tichigan Road <u>N</u> *Northeast* to 6437 Tichigan Road N From 29205 White Oak Lane *East* to 29134 White Oak Lane 6522 Buena Park Rd From 6601 Riverside <u>Dr</u> *Southwest* to 6301 Riverside Rd

#### Tichigan Bays

From 6411 Willow Ln *North* to 6621 Willow Ln (includes Willow Ct) From 29129 Beechwood Ln *East* to 29103 Beechwood Ln

### **Burma Road Bays**

From 6824 Burma Rd South to 6704 Burma Rd From 28636 Beach <u>Dr</u> West to 6725 Irma Ln (Includes Irma Ct)

### East River Bay Road Bays

From 6472 Blue Heron Point <u>Dr</u> South to 6422 Blue Heron Point <u>Dr</u> From 6320 Crane Ct South to 6300 Crane Ct From 6240 Briarwood Cir Southeast to 28801 Briarwood Cir From 6520 Washington Rd East to 6425 Washington Rd From 6328 River Bay Rd South to 6212 River Bay Rd N

War Bonnet Lane & Back Side of Island View Ct (9 Properties, 450 CY per year)

From 28967 War Bonnet Lane South to 29031 War Bonnet Lane (Excludes From 5710 Island View Ct East to 5618 Island View Ct

#### Fox Isle Condos & Marina Cove Condos

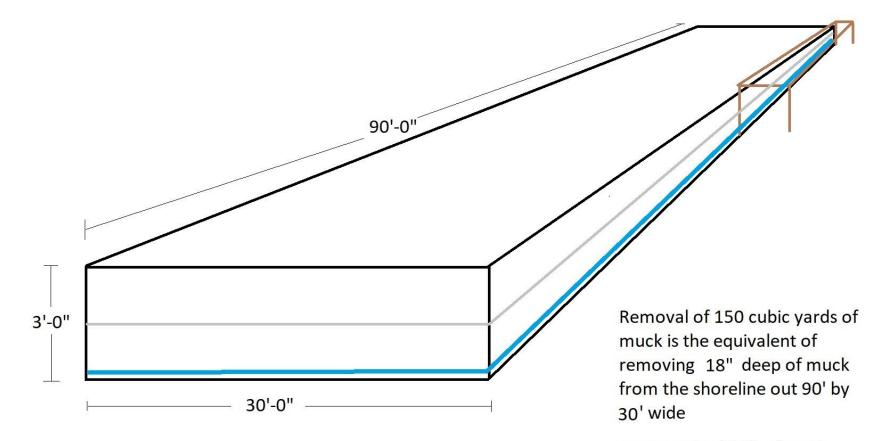
300 Foxwood <u>Dr</u> *North* to 405 Fox Isle Park From 230 Milwaukee St N North to 636 Oak Lodge Road (includes Marina Ct)

What About Linda's Canal (16 Properties, 800 CY per year)

From 6645 Heidelberg Circle *South* to 6601 Heidelberg Cir From 28837 Beach <u>Dr</u> *South* to 28837 Beach <u>Dr</u> From 6632 Canal Ln *South* to 6600 Canal Ln

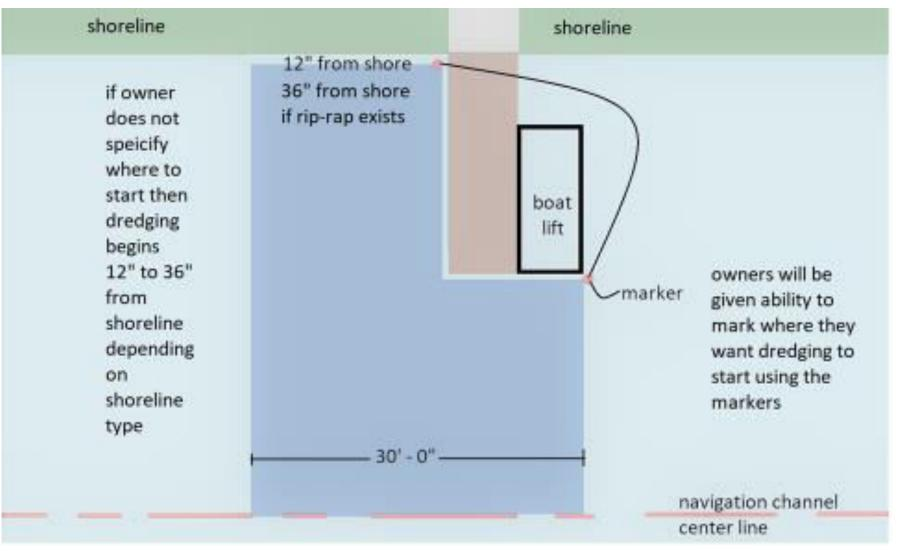
Heidelberg Court (8 Properties, 400 CY per year) From 6616 Heidelberg Court South to 6504 Heidelberg Court

### What does 150 cubic yards look like?



or removing 3'-0" of muck from a 30' wide path from shore out 45'

# What does this look like for my pier/shoreline?



```
Schedule:
            December-March:
in permitting phase, engineering for project
      manual/dredging bid package.
                  April:
        Dredgers will bid on project
                   May:
   Voting on Project by Affected Owners
                   July:
             Dredging Begins
```

		Navigation Path Sq Footage -				
		Dredged 1.5 feet depth 25 ft		Estimated # of P	Participant CY @ 50CY	
	Polygon #	wide	Navigation Path CY	Participants	each for 3 Yrs	Total Cubic Yards
South Tichigan Lake						
Elm Island Bay	11-13	118,247	6,569	51	7650	14,219
Fox Isle Condos and Marina Cove Condos	13-17	69,823	3,879	70	10500	14,379
Foxwood		-	-	56	8400	8,400
		188,070	10,448	177	26,550	36,998
Central Tichigan Lake						
Buena Lake	5,7,8,	210,856	11,714	70	10500	22,214
Island View Bay	0,2,10,13	113,772	6,321	50	7500	13,821
War Bonnet and Island View Ct	6	26,213	1,456	9	1350	2,806
Elm Island Circle and Riverside Rd channel	11	49,791	2,766	15	2250	5,016
Elm Island Drive and Circle	10	60,146	3,341	20	3000	6,341
		460,778	25,599	164	24,600	50,199
North Tichigan Lake Conservancy Bay to Mouth of Tichigan Lake						
Channel Road	8	150,839	8,380	45	6750	15,130
TIchigan Road and White Oak Lane	10	5,686		29	4350	•
Forest Isle Lane and Orchard Lane	7	66,599		21	3150	-
Riverside Road and Buena Park Rd	11	59,042	3,280	26	3900	
Tichigan Bays	1-3	40,930		26	3900	
Burma Road Bays	12,13	14,807	823	19	2850	3,673
River Bay Rd	5	115,492	6,416	47	7050	13,466
Linda's Canal	4	-	-	18	2700	2,700
Heidelberg Circle	14	18,881	1,049	8	1200	2,249
		472,276	26,238	239	35850	62,088
TOTALC		4 404 404	(a) 205	F00	07.000	149,285
TOTALS		1,121,124	62,285	580	87,000	149



#### Waterford Waterway Management District

**Small Scale Dredging Project** 

#### Physical Description of Areas to Be Dredged:

#### Elm Island Bay & Fowlers Bay

From 4622 Empire Lane *East* to 4732 N River Bay Road From 28811 Elm Island Drive *West* to 29333 Elm Island Dr From 28910 Elm Island Drive *West* to 29030 Elm Island Dr From 5020 Elm Island Circle *Northwest* to 4946 Elm Island Circle \**Excludes 4920 Elm Island Circle North to 4944 Elm Island Circle*\* From 4918 Elm Island Circle *South* to 4800 Elm Island Circle

#### Buena Lake

From 4735 Riverside Road *North* to 4901 Riverside Road From 4909 Riverside Road *North* to 5239 Riverside Road From 5409 Scenery Drive *North* to 5737 Scenery Drive From 5724 Peninsula Drive W *South* to 5401 Peninsula Drive W From 5729 Peninsula Drive E *South* to 5405 E Peninsula Drive E

#### Island View Bay (50 Properties, 2,500 CY per year)

From 28702 Gawin Dr *West* to 28712 Gawin Dr From 5718 Island View Dr *Southeast* to 5633 Island View Ct From 28810 Wood Dr *East* to 28713 Wood Dr From 5700 N River Bay Rd *North* to 5962 N River Bay Rd

#### Conservancy Bay to Mouth of Tichigan Lake

From 29214 Forest Isle Lane *West* to 29314 Forest Isle Lane (Includes Dickinson Ln) From 29318 Orchard Land *West* to 29429 Riverview Lane From 6732 Channel Road *South* to 6400 Channel Road From 6401 Tichigan Road N *Northeast* to 6437 Tichigan Road N From 29205 White Oak Lane *East* to 29134 White Oak Lane 6522 Buena Park Rd From 6601 Riverside Dr *Southwest* to 6301 Riverside Rd

#### Tichigan Bays

From 6411 Willow Ln *North* to 6621 Willow Ln (includes Willow Ct) From 29129 Beechwood Ln *East* to 29103 Beechwood Ln

#### Burma Road Bays



From 6824 Burma Rd *South* to 6704 Burma Rd From 28636 Beach Dr *West* to 6725 Irma Ln (Includes Irma Ct)

#### East River Bay Road Bays

From 6472 Blue Heron Point Dr *South* to 6422 Blue Heron Point Dr From 6320 Crane Ct *South* to 6300 Crane Ct From 6240 Briarwood Cir *Southeast* to 28801 Briarwood Cir From 6520 Washington Rd *East* to 6425 Washington Rd From 6328 River Bay Rd *South* to 6212 River Bay Rd N

#### War Bonnet Lane & Back Side of Island View Ct (9 Properties, 450 CY per year)

From 28967 War Bonnet Lane South to 29031 War Bonnet Lane (Excludes From 5710 Island View Ct East to 5618 Island View Ct

#### Fox Isle Condos & Marina Cove Condos

300 Foxwood Dr *North* to 405 Fox Isle Park From 230 Milwaukee St N North to 636 Oak Lodge Road (includes Marina Ct)

#### What About Linda's Canal (16 Properties, 800 CY per year)

From 6645 Heidelberg Circle *South* to 6601 Heidelberg Cir From 28837 Beach Dr *South* to 28837 Beach Dr From 6632 Canal Ln *South* to 6600 Canal Ln

#### Heidelberg Court (8 Properties, 400 CY per year)

From 6616 Heidelberg Court South to 6504 Heidelberg Court